

All brand and product names are registered trademarks, trademarks or service marks of their respective holders. Alpha blending technology is used for transparency effects. SPECIFICATIONS SUBJECT TO CHANGE WITHOUT NOTICE

FURUNO ELECTRIC CO., LTD. FURUNO ESPAÑA S.A.
Nishinomiya, Hyogo, Japan
www.furuno.co.jp Madrid, Spain
www.furuno.es **FURUNO U.S.A., INC.** Camas, Washington, U.S.A. www.furunousa.com **FURUNO (UK) LIMITED** Havant, Hampshire, U.K. www.furuno.co.uk FURUNO FRANCE S.A.S. Bordeaux-Mérignac, France www.furuno.fr

**FURUNO DANMARK AS FURUNO NORGE A/S** Ålesund, Norway www.furuno.no

FURUNO SVERIGE AB Västra Frölunda, Sweden www.furuno.se **FURUNO FINLAND OY** Espoo, Finland www.furuno.fi FURUNO POLSKA Sp. Z o.o. Gdynia, Poland www.furuno.pl

FURUNO DEUTSCHLAND GmbH Rellingen, Germany www.furuno.de **FURUNO EURUS LLC** 

FURUNO HELLAS S.A.

10045U Printed in Japan Catalogue No. R-195c







Adding a New Dimension to 3D

Onboard vessel navigation has undergone something of a revolution in recent years.

Never before has so much information been available to you to improve and enhance your boating experience.

FURUNO's dedication to deliver the most intuitive, integrated onboard navigation solutions has lead to the launch of NavNet 3D, a powerful new tool designed to integrate all navigation functions on a modern leisure vessel in one easy to use control unit.

Let NavNet 3D take you easily to routes less travelled.



# FURUNO's NavNet 3D allows complex tasks to be performed through a simple user interface.

Cleverly integrating all the instrumentation on your vessel to give you a stress-free boating experience. Once you start using NavNet 3D you will be amazed to see how completely different it is from existing onboard navigation systems.

NavNet3D expands your horizons.

## TimeZero™ Technology makes chart redraw a thing of the past.

NavNet 3D utilizes cutting-edge technology, called "TimeZero™". "TimeZero™" facilitates instant chart redraw, allowing you to zoom in and out, change display mode and manage points and routing seamlessly. There is no time lag for redraw, everything takes place in real time. For the ultimate in flexibility and the fastest NavNet 3D redraw, look to the Black Box (MFDBB), which features a super-charged graphics processor.



### Instinctive, clear chart presentation.

NavNet 3D adds a whole new dimension to chart presentation. You can choose a 2D aerial view of the navigation chart or a 3D navigation chart with adjustable viewing points. Switch on Satellite PhotoFusion™, and photographic images are incorporated into chart presentation. Driven by a simple user interface, all this information helps to improve your situational awareness by giving you unprecedented control over your charting environment.

## NavNet 3D RotoKey™ puts a whole new spin on "User Friendly".

NavNet 3D challenges a conventional menu operation scheme with the new concept the "RotoKey™", on-screen revolving menu keys. By turning a rotary knob on the control panel, RotoKey™ will be activated to give you full access to NavNet 3D controls.







## **NavNet 3D Features**

NavNet 3D is built around a powerful graphic engine, managed by TimeZero<sup>™</sup> technology. This system adds new presentation options on top of conventional 2D chart presentation: 3D chart and Satellite PhotoFusion™, a new hybrid blend of detailed satellite imagery containing critical chart data. In these modes it becomes possible to visually grasp the exact position of your craft in a wider perspective.



#### **Navigate in True 3D**

NavNet 3D incorporates "native 3D chart architecture" that allows for a full time 3-dimensional presentation, as opposed to 2D charts that require special effects to appear 3-dimensional. With NavNet 3D's true 3D environment, you can see all of the information you want with no limitations on what information you wish to view. Plan your routes and enter points directly on your raster or vector native 3D charts. Overlay a variety of data with a touch of the RotoKey™, such as Radar overlay, AIS and ARPA targets plus all of your chart symbols and depth soundings; any and all of the information can be displayed at will. This is the beauty of navigating in NavNet 3D, you have full control over the presentation at all times.



3D Raster



3D Vector



C-Map by Jeppesen 3D Vector (option)\* \* For detailed information, please refer to page 17-18.

## **Satellite PhotoFusion™**

Our high-resolution satellite photography can now be fused with raster or vector chart information. Land areas (zero depth) are completely opaque, so that these areas are displayed with high-resolution satellite photos on the chart. As the depth increases, the satellite photography becomes more transparent so that you will know where the shallows end and the deeper water begins. High-resolution satellite photography aids in seabed classification so that you will be able to easily identify areas of sand, rock, coral, and other obstructions.





Satellite & Raster/PhotoFusion™ (High-resolution)



Satellite & Vecter/PhotoFusion $^{\text{TM}}$ (Low-resolution)

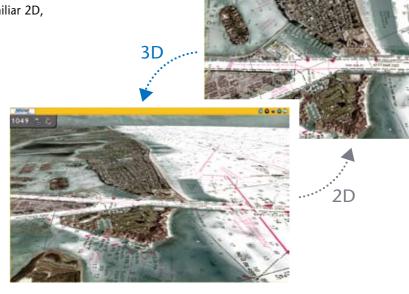
The high-resolution photography for Satellite PhotoFusion™ is not available in certain areas.

Please consult with the distributor in your area for availability.

#### 3D Key

Even though the charts are always operating in their native 3D environment, one long press of the 3D key will toggle the chart from 3D to a familiar 2D, top-down perspective and vice versa.





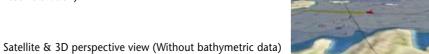






Satellite & 3D chart orientation (with bathymetric data)

Bathymetric data is needed to display Satellite PhotoFusion™ in 3D. Without the bathymetric data, you can still view the perspective 3D. (without contour elevation)



Bathymetric data is currently under development in some areas. Please consult with the distributor in your area for availability.



# The Only Acceptable Wait Time is Zero: TimeZero™ Technology Changes Your Perspective on Chart Redraw

Its high-speed processor and powerful graphic engine deliver TimeZero™ technology that facilitates seamless chart handling, zooming and panning without the screen disappearing.

Blink and you will miss it! TimeZero™ will dramatically speed up your onboard decision-making

by greatly simplifying chart handling actions. NavNet 3D TimeZero<sup>™</sup> technology redefines the meaning of stress-free operation. For the ultimate performance in chart redraw, step up to the NavNet 3D Black Box.




#### **Chart scaling without limitation**

This completely new system design allows you to zoom seamlessly and continuously to whatever chart scale you desire. Instead of limiting you to a small handful of chart scales to choose from like traditional chart plotters, TimeZero™ architecture allows you to zoom in or out to the exact magnification level you like without steps or limitations.

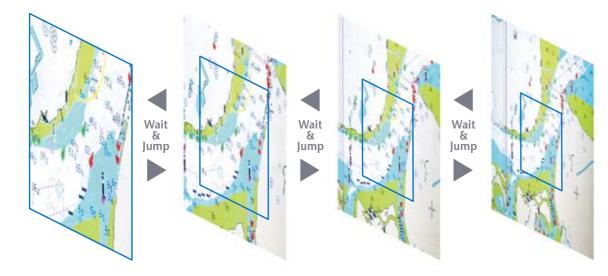






Smooth scaling delivers any range scale you desire.

#### **Conventional Chart Plotter**




Conventional chart plotters have fixed range scales that you select from.

#### Easy chart panning gives you freedom to explore

You can pan the chart freely by simply pressing the scrolling pad. This gives you freedom to explore the chart, allowing you to focus on a specific area ahead of or around your craft with greater intensity without losing track of your position on the chart. Explore the chart data at your leisure, and then instantly return to own ship at the touch of a single dedicated button. Displaying True and Relative Motion is now more intuitive than ever before. TimeZero™ technology provides a useful utility for focusing on a specific direction such as the area ahead of your craft.








# Scalable operating system accommodates everyone from new boaters through to experienced navigators

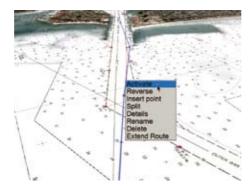
NavNet 3D is designed to give you a user-friendly operating environment all the time through its scalable operating system. NavNet 3D's scalable operating system allows you to select the functions you wish to control from an extensive list of options.



#### **1** Point & Shoot Interface


NavNet 3D allows for a more straightforward user interface with a combination of both RotoKey<sup>™</sup> and a familiar point-and-shoot cursor pad control. The power of point-and-shoot interface allows for incredibly simple operation - click anywhere on the screen for context-sensitive options for that area. Click on any data box to access detailed information for that function. A variety of features can be accessed through a familiar left or right click interface. You can also connect a generic USB mouse to further simplify operation.





#### 2 DISP Key

One press of the DISP button allows you to easily select the presentation you desire. Five intelligently designed hot-pages are available to you right out of the box, with the ability to save up to ten custom hot-pages. Customize any hot-page with a simple long press of the RotoKey $^{\text{TM}}$ , which launches the hot-page wizard.



Hot-page wizard

### **3** RotoKey<sup>™</sup>

This is NavNet 3D's revolutionary new control that merges the power and versatility of soft keys with an easy-to-use rotary knob! One turn of the RotoKey™ gives you instant access to full control of NavNet 3D. The RotoKey™ is designed as a part of NavNet 3D's scalable operating system; a short press of the RotoKey™ gives you access to a user-selected set of the functions that you select upon installation from Basic, Standard, Full or Custom, while a longer press of the key displays all of the functions available. Never leave your navigation screen to enter a menu again!








#### **4** Range Key

Simple press of the Range key allows you to adjust to the range scale of your choice with smooth zooming-in/out actions—thanks to  $\mathsf{TimeZero}^\mathsf{TM}$  technology.

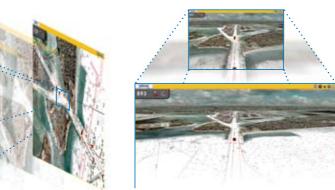


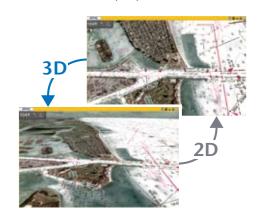
#### **6** Scrolling Pad

The scrolling pad allows independent scrolling and panning capabilities from a dedicated omni-pad. Pan the chart or shift the radar quickly and seamlessly. You can also control Axis IP cameras without accessing complicated menus or changing your current presentation.



One long press of the 3D key will toggle the chart from 3D to a familiar 2D, top-down perspective. While the chart remains in its native 3D environment, only the perspective shifts. Press the key again and you toggle back to 3D. There is no special mode required to shift back to 3D perspective.



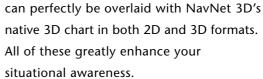






#### New Ultra High Definition (UHD™) Digital Radar

NavNet 3D integrates Ultra High Definition (UHD™) Digital Radar. This facilitates fully automatic, high precision Gain and Sea Clutter and Tuning Control for hands-free operation and optimum performance. One of the most striking features of FURUNO UHD™ Digital Radar is a fully independent "Real-Time" dual range radar display, which scans and displays two different radar ranges simultaneously with no lag at all. UHD™ Digital Radar is fully integrated into NavNet 3D's revolutionary TimeZero™ technology, facilitating real seamless radar zoom without any display blackout (MFDBB). Also, the high-resolution radar image





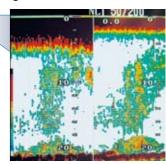
## **FURUNO Digital Filter (FDF™) Fish Finder**

You probably know about digital fish finders, but are not quite sure what they really mean. FURUNO Digital Filter (FDF™) fish finders feature advanced filtering capabilities and digital auto tuning, which eliminate noise and hence automatically spotting individual fish with staggering accuracy and detail. Whether it is used for shallow or deep water, FURUNO FDF™ fish finder gives you what you would expect from a fish finder at all times.



Enhanced shallow water detection by suppressing surface clutter.





Conventional fish finder



# **NavNet 3D Digital Sensors**

Reliability of NavNet 3D lies in its excellent sensor performance, which is the result of the application of advanced Digital Signal Processing to both NavNet 3D radar and fish finders. These NavNet 3D digital sensors greatly boost your target detection and presentation capabilities.

#### **Ultra High Definition (UHD™) Digital Radar**

FURUNO has taken its NMEA award-winning radar technology to the next level with Ultra High Definition Digital Radar. UHD™ offers crystal clear target presentation with automatic real-time digital signal processing. Antenna rotation speed (24/36/48 rpm) is automatically shifted appropriate to the pulse length you operate with. Commercial-grade radar performance is now available in the NavNet 3D ultimate leisure navigation suite.



#### NavNet 3D Real-time Digital Auto Gain/Sea Clutter Controls

NavNet 3D employs revolutionary real-time digital auto Gain/Sea controls to deliver crystal clear radar presentation. With this new technical application, NavNet 3D computes and applies an adaptive omni-directional anti-clutter filter with variable intensity depending on bearing.




Auto Gain/Sea Controls On



Auto Gain/Sea Controls Off



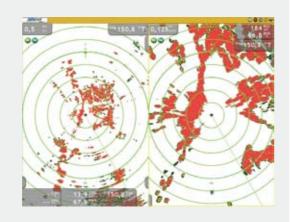
Auto Gain/Sea Controls On



Auto Gain/Sea Controls Off

#### Real-time Dual Range Radar

NavNet 3D's simultaneous scanning technology drives our powerful dual-range radar, providing unsurpassed target detection. With each sweep of antenna, dual progressive scan transmissions are sent, received and processed to display two separate radar ranges on your NavNet 3D display all at the same time. Each radar presentation acts autonomously, allowing for manipulation of individual gain and clutter controls.

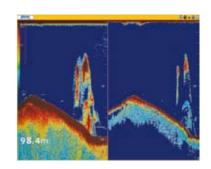


#### FURUNO Digital Filter (FDF™) Fish Finder

FURUNO's DFF1 and DFF3 and new BBDS1 (available Late 2010) feature the FURUNO Digital Filter (FDF™) technology. These new digital Network Sounders can turn any NavNet display into a powerful, dual frequency digital fish finder.

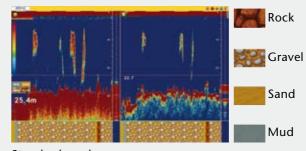


The main difference between digital and conventional fish finders lies in the filtering capabilities and auto adjustments. Our award winning FDF™ technology helps to optimally adjust gain, STC (Clutter) and output power as well as suppress surface clutter. It also makes the picture clearer and easier to decipher. However, even the best digital filter won't help unless you start with a solid basis, such as FURUNO's renowned fish finder technology. This is why FURUNO has been the best friend of fishermen for generations.

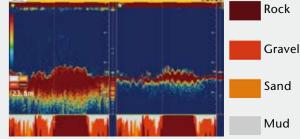


### NEW Bottom Discrimination Display (with BBDS1 only)\*

NavNet 3D can show the bottom discrimination information from the depth sounder echogram. Utilizing the new Network Fish Finder BBDS1 (available Late 2010). Bottom discrimination can be displayed in four categories. "Rock", "Gravel", "Sand" and "Mud", in either easy to read graphics of color display modes. The bottom discrimination function provides you with valuable information to help you locate rich fishing grounds to boost the days catch. There are two bottom discrimination diaplay modes selectable:



Standard mode:
Only the most prominent bottom category of the spot will be displayed.



Probability mode: The proportion of the bottom sediment of the spot is displayed in graph.

<sup>\*</sup> Bottom discrimination display mode can be used in the following conditions: Water depth: 5 m and deeper\*\*

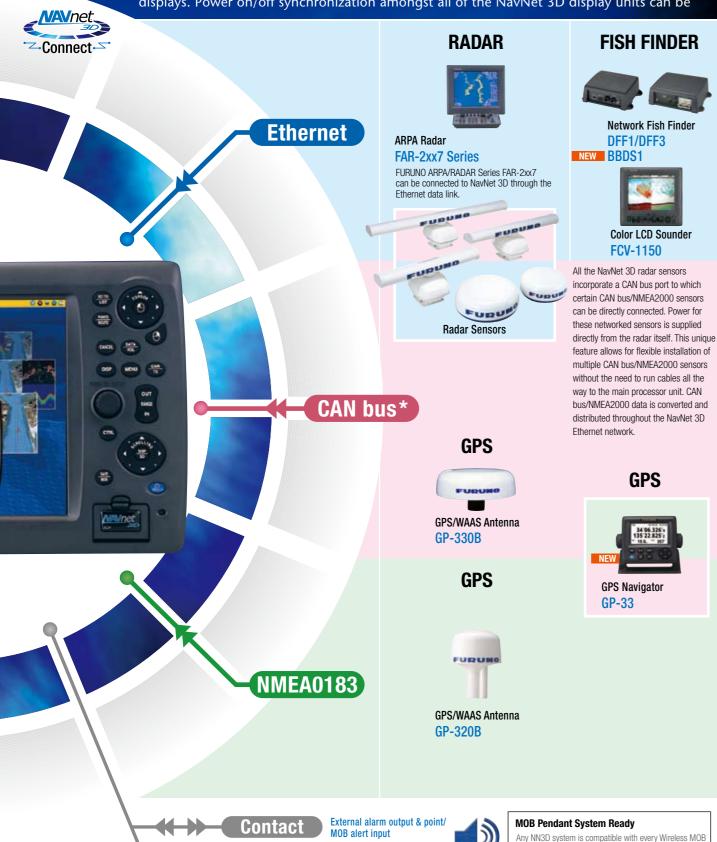
<sup>\*\*</sup> Please note, the water depth figures above are a guide only and operational performance may vary depending on transducer installation technique and the acoustic environment around the vessel.

# NavNet 3D Network: Building Block Solution

NavNet 3D is built on an Ethernet network, allowing you to add as few or as many components as you desire along with up to ten displays to create your perfect navigational suite. Further, you can connect NMEA0183 and CAN bus devices to any display or BB processor and share that information across the Ethernet network automatically. User setting data can also be transferred by using SD cards for synchronization of operation settings amongst networked displays. Power on/off synchronization amongst all of the NavNet 3D display units can be

achieved when the dedicated Ethernet hub HUB101 is used.

The NavNet 3D system is built upon the most advanced chart plotter technology. Add to this UHD™ Radar and FDF™ Fish Finder, along with your choice from a wide variety of sensor options and up to ten displays. In addition, FURUNO's NAVpilot autopilot can also be connected to the system. It is easy to see how the basic chart plotter display becomes the genesis of the most sophisticated navigational suite available.



Stereo









U-AIS Transponder



**Network Weather Facsimile Receiver** FAX-30

FAX



MAXSEA TimeZero **Explorer PC Software** 



**CAMERA** 

IP Camera

**SENSORS** 

Depth/Speed/Temp Sensor

Weather Station

WS-200

**DST-800** 





**Integrated Heading Sensor PG-700** 

FURUM

Satellite Compass





RD-33

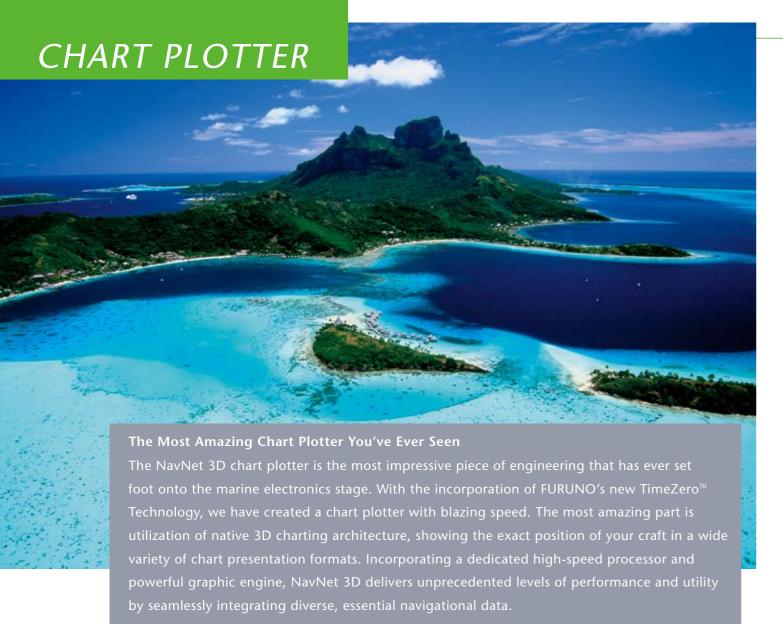




Satellite Compass

Pendant System through the MOB Contact Closure Input.

CAN bus is a communication protocol that shares multiple data and signals through a single backbone cable. You can simply connect any CAN bus devices onto the backbone cable to expand your network onboard. With CAN bus, IDs are assigned to all the devices, and status of each sensor in the network can be detected. All the CAN bus devices can be incorporated into the NMEA2000 network.



#### NEW

### NavNet 3D expands its versatility with the addition of "C-Map by Jeppesen" charts\*

NavNet 3D is the only chart plotter on the market providing users the ability to choose from pre-loaded official NOAA raster and vector charts, or optional "C-Map by Jeppesen"\* and "Datacore by Navionics" vector cartography. Fully integrating the cutting-edge data analytic algorithm together with high-resolution image processing technique, Mapmedia delivers digital navigation charts and satellite photography with absolute clarity and detail. Mapmedia vector and raster charts are built upon 3D architecture, which is smoothly integrated with NavNet 3D's TimeZero™ technology.



#### Mapmedia Raster

Raster charts are digitized scans of NOAA paper charts. For the traditionalist who is used to the touch and feel of a paper chart, Mapmedia raster is the option for you. Unlike conventional raster charts, high-resolution scans have been applied to Mapmedia raster so that the chart quality will not deteriorate even when viewed at the smallest of range scales.





Mapmedia Rastar Radar-Chart overlay

#### Mapmedia Vector

Vector charts contain a huge volume of information in different layers, each of which can be selectively displayed. As you zoom into the chart, increasing levels of detail can be seen without any sacrifice in image resolution.



Mapmedia NOAA Vector



NOAA Vector + Satellite PhotoFusion™

#### NEW

NavNet 3D now offers three different sources of vector chart options with the addition of C-Map by Jeppesen\*. Optional "C-Map by Jeppesen" vector cartography\* delivers a wealth of important chart detail for navigation, including spot soundings and depth contours.



\*A software update (v2.05) will be necessary to use the new "C-Map by Jeppesen" charts, which will be available for download at www.NavNet.com.





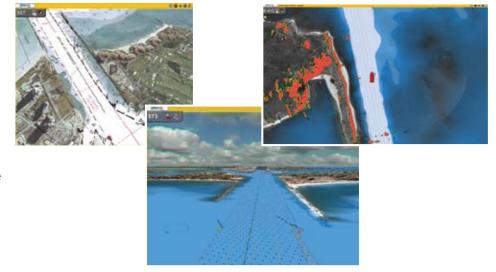
Mapmedia C-Map by Jeppesen 2D Vector



 $C\text{-}Map\ by\ Jeppesen\ 3D\ Vector\ +\ Satellite\ PhotoFusion^{\text{TM}}$ 

#### Satellite PhotoFusion™

Satellite photography is included in the Mapmedia Raster and Vector charts, and Satellite PhotoFusion™ with the charts is a feature available only with FURUNO's NavNet 3D. Land areas (zero depth) are completely opaque, so that these areas are displayed as satellite photos on the chart. As the depth increases, the satellite image is merged with the chart data to provide you, the user, with added detail on seabed areas in shallow water without losing vital chart information. In deeper water where the satellite image has no detail to offer, the chart is displayed without alteration. This ensures that navigational integrity is not only maintained but also enhanced where it is most needed in areas where grounding might be a risk.



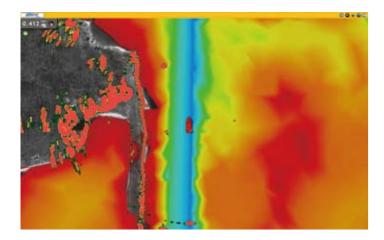
On top of the cartography, you can save the following marks and points in the NavNet 3D internal memory:

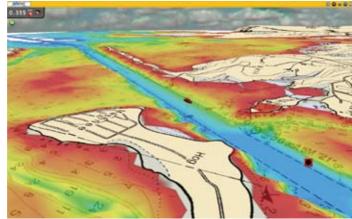
- ▶ Up to 10,000 ship's track points;
- ▶ Up to 2,000 points and
- ▶ 200 planned routes, within which up to 100 waypoints can be placed.



#### **Depth Shading**

A depth color scale can be applied on both 2D and 3D vector and raster charts. Transparency levels can be adjusted so that the chart data is visible beneath the color shading. This unique feature allows you to view water depths at-a-glance with vibrant colors. No more searching for depth numbers, when you can simply set depths to your specified colors. Whether you want to see the depth for navigation or fishing purposes, this new feature makes it easier than ever.





Bathymetric data is needed to display underwater presentation in 3D. Bathymetric data is currently under development in some areas. Please consult with the distributor in your area for availability.

#### **NAV Data Display and Engine Monitoring**

#### **NAV Data Display**

Selected NAV data can be shown at the edges of the screen in nav data windows.



#### **1** Range Data

Automatically changes range scale settings between long range (mile, nautical mile or kilometer) and short range (foot, meter or yard) according to the current display range.

#### 2 Cursor Data

Shows the latitude and longitude position where the cursor is on the chart.

Information to be displayed

► Position ► Range ► Bearing

#### 3 Ship's Data

These user-specified data boxes allow you to display the information you want to see. Customize the data boxes to show single or multiple pieces of information. Click on the box and it will show you the variety of data you can display. When you select multiple data, it will rotate at a specified time interval.

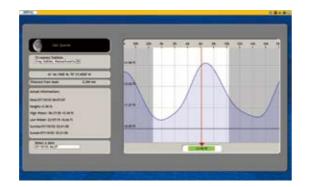
Information to be displayed



#### **Preloaded Tides information**

NavNet 3D also comes preloaded with tides information of worldwide coverage, which can be overlaid with the chart display.






#### Tide Symbol

Tide symbols are located where tide stations are. When you place the cursor over a tide symbol, the symbol is magnified.

By selecting a tide symbol, you can view a graph for predictions for maximum and minimum tide heights as well as times for sunrise and sunset.

#### **On-screen Navigational Instrument**

NavNet 3D delivers various on-screen navigation instrument displays.



#### 1 Compass Rose display

In the Compass Rose display, you can view the heading, bearing to the waypoint and COG information at the same time in order to see if your craft is on the right track.

#### 2 Engine Monitoring

When interfaced with an engine that outputs data in NMEA 2000® format, NavNet 3D can show an on-screen engine monitoring display. The information displayed includes: tachometer, boost pressure, engine temperature and oil pressure.

#### **3** Wind Speed and Direction

Either true or apparent wind speed and direction can be shown, when interfaced with a wind sensor.





- ► Seamless zoom in/out radar range scales (MFDBB)
- ▶ Enhanced auto gain and anti-clutter controls and auto tuning
- ▶ 48 rpm antenna rotation speed for HSC and river applications
- ▶ Adaptive antenna rotation speed according to pulse length
- ▶ Spot-on radar overlay on both 2D/3D chart presentation with aid from heading sensors
- ▶ True echo trail shows an afterglow of moving radar targets
- ▶ True Color Radar shows density of targets (32 color levels for the MFD8 and MFD12, 256 color levels for the MFDBB)
- ▶ Radar Guard Zone and Watchman features alert you to potential danger
- ▶ Dual VRM (Variable Range Markers) and dual EBL (Electric Bearing Lines) give distance and bearing indications
- ▶ Off-center display allows you to focus on specific direction with a simple press of the cursor pad

**Radar Sensors** 

The NavNet 3D radar processor is

plug in Ethernet and power cable

incorporated into a Radome antenna or

a gearbox for an open antenna. Simply

connectors, and you will have a digital

network. The IP address is automatically assigned to the radar sensor upon

plugged into the network, facilitating

real Plug and Play installation.

radar sensor within your NavNet 3D

▶ IP address is automatically assigned to deliver Plug and Play installation

## Real-time Dual Range Radar presentation thanks to dual progressive scan method

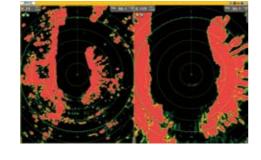
enhances situational awareness.

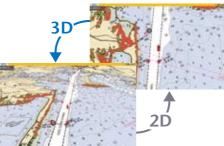
NavNet 3D simultaneous scanning technology allows dual progressive scan to display and update two radar pictures of long and short range at the same time, as opposed to alternate update of two different radar range scales in typical conventional dual range radar. Autonomous control over gain and anti-clutter can be performed on each radar display in the dual radar mode. This can be used to have one screen with the gain set to locate birds and buoys, while you use the other radar screen to navigate.

and signal processing technologies, UHD™ Digital Radar greatly



Radar image of spot-on accuracy can be overlaid with the chart information. Not only is it done with the conventional 2D chart format, but also it can now be projected onto 3D chart presentation! Radar range scales in the radar-chart overlay entirely depend on the range scales in the chart presentation, allowing you to view the radar image on the chart information in whatever magnification level you desire. (Appropriate heading sensor is required.)





# **NavNet 3D Radar Sensor Options**

		DRS2D	DRS4D	DRS4A	DRS6A	DRS12A	DRS25A
Output Power	r	2.2 kW	4 kW	4 kW	6 kW	12 kW	25 kW
Size		19 inch	24 inch	3.5 ft	4 ft	4 ft/6 ft	4 ft/6 ft
Antenna Type		Radome	Radome	Open	Open	Open	Open
D 147 1.1	Horizontal	5.2°	4.0°	2.3°	1.9°	1.9°/1.4°	1.9°/1.4°
Beam Width	Vertical	25°	25°	22°	22°	22°/22°	22°/22°
Max. Range		24 nm	36 nm	48 nm	64 nm	72 nm	96 nm
48 rnm Canal	ility	•		•	•	•	

Real-Time Digital Auto Gain/Sea Controls

NavNet 3D employs revolutionary real-time

crystal clear radar presentation. With this new

technology, NavNet 3D computes and applies

an adaptive omni-directional anti-clutter filter

with variable intensity depending on bearing.

digital auto Gain/Sea controls to deliver

Automatic radar plotting utility is one of the standard features of the NavNet 3D radar. Up to 30 targets can be simultaneously acquired and tracked to show you the heading direction and speed of the targets. AIS target tracking can also be performed when the FA-30/50/150 is interfaced with NavNet 3D.

ARPA/AIS target tracking
















Auto Gain/Sea Controls Off

#### **FURUNO CAN bus base network**

FURUNO

The NavNet 3D radar sensor incorporates an CAN bus port to which FURUNO's CAN bus sensors such as the WS-200 Weather Station and the SC-30 Satellite Compass can be directly connected. Power for these networked CAN bus sensors is supplied from the CAN bus. This unique feature allows for flexible installation of multiple CAN bus sensors without the need to run cables all the way to the main processor unit. CAN bus data can be converted and distributed throughout the NavNet 3D Ethernet network.



## 21-22

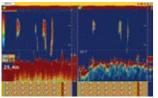


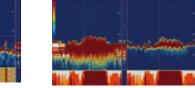
BBDS1

NEW

#### **Bottom Discrimination Display**

The BBDS1 is the latest addition to the product line-up of network fish finders, which enables NavNet 3D to display seabed bottom discrimination.





Probability mode Standard mode

(FDF™) Fish Finder technology ▶ Selectable display modes include High or Low Frequency,

▶ Enhanced detection of fish targets by FURUNO Digital Filter

- Dual Frequency, Zoom, Nav Data, A-Scope, Marker Zoom, Bottom Zoom or Bottom-Lock
- ▶ New Bottom Discrimination Display mode available (BBDS1)
- ► FURUNO Free Synthesizer (FFS) transceiver to let you choose any two operating frequencies from 28 to 200 kHz
- ▶ Audio and visual alarms alert you whenever preset limits are met for water depth, water temperature and fish echoes
- ▶ Two selectable automatic gain control modes: Cruising and
- ▶ IP address is automatically assigned for true Plug and Play installation

For detailed information, please refer to page 14.

#### **NEW** Network integration with NavNet 3D

Via Ethernet interface, the FCV-1150 brings professioal fish finding technologies onto the NavNet 3D network. This advanced configuration enables you to install the FCV-1150 anywhere onboard within reach of a LAN cable. Auto range, auto gain, shift and zoom controls can be performed from both NavNet 3D and the FCV-1150\*\*.

FCV-1150

Connect directly to a Multi-Function Display, Black Box or to an

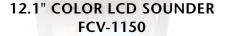
power. Both support a variety of transducer options.

Ethernet hub with a single Ethernet cable. The DFF1 and new BBDS1

have 600 W or 1 kW output power, while DFF3 has 1/2/3 kW output

\*\* Manual gain control and mode selection can only be done by the FCV-1150.







# DISPLAY





#### **NavNet 3D Display Options**

BlackBox options with custom monitors of screen resolution up to SXGA enhanced by anti-reflective glass coating that allows operation even under the direct sunlight.

#### 8.4" and 12.1" MFDs

Choose from 8.4" or 12.1" NavNet 3D MFDs. Its low profile design fits beautifully right into your helm console. Fog-free structural design has been applied to both MFD8 and MFD12 so that the presentation will never be disturbed by water condensation, caused by air gap between the LCD and the front coverplate.

#### MFD8



#### MFD12



#### **BlackBox Configuration**

The NavNet 3D BlackBox configuration is available for those who wish to make use of a display of your choice together with a powerful NavNet 3D BB processor. You can select either FURUNO's lineup of 15", 19" Marine LCDs or other third party displays.








MFDBB Processor

Combine 12.1" Display Control Unit (display with keyboard control unit) DCU12 together with MFDBB Processor to configure the NavNet 3D BlackBox system

N.B., NavNet 3D Processor is not included in the DCU12.



Combine FURUNO's Marine LCD MU Series with MFDBB Processor and Keyboard to configure the NavNet 3D BlackBox system

#### **Easy Flush Mount Installation**

Flush mount installation can be done more easily than ever. All the NavNet 3D display options attach to the mounting console with bolts from the front side.






#### **NavNet 3D Display Options**

	MFD8	MFD12	MFDBB
Screen Size	8.4" LCD	12.1" LCD	12.1" SVGA (800 x 600)
and Resolution	VGA (640 x 480)	SVGA (800 x 600)	15" XGA (1024 x 768)
and Resolution	Video Out Resolution: VGA	Video Out Resolution: SVGA	17" SXGA (1280 x 1024)
Brightness	700 cd		
NMEA0183 in/out	3 x in/out ports		
CAN bus/NMEA2000®			
Ethernet (100 BASE-TX)	1 port		4 port hub included
USB	1 x U	1 x USB 1.1	
Video IN (NTSC/PAL)	2 inputs		4 inputs
SD Card Slot	2 slots		2 slots in a control unit
Audio IN/OUT	1 output		

#### Changing display arrangements is simpler than ever before!

NavNet 3D allows you to customize your display from a single screen presentation up to a four-way-split arrangement. NavNet 3D comes standard with five display hot-pages to select, with the ability to increase your options to ten hot-pages. Rearrange the display configuration to suit your style by combination of the DISP key and RotoKey™. You can freely configure the display so that you will have the information you want right where you want it!







#### Single Screen Display

In this mode, you can place the presentation of chart plotter, radar, fish finder and external video camera.



#### **Split-Screen Display**

NavNet 3D allows you to split the screen up into four separate segments. In each segment, you can place the following information.

- 1 You can place the presentation of chart plotter, radar, fish finder and external video camera in the halfway-split screen.
- 2 In the quarter-split-screen, you can place the presentation of chart plotter, radar, fish finder, external video camera and navigation instruments.





External

Navigation

**Status Bar and Status Icons** 

The status bar at the top of the display provides you with operating information with text messages and sensor status icons.

#### **Default**





#### **Sensor Status Icons**

The sensor status icons show whether the sensors are active or inactive. The sensor icons are animated when active, and a red "X" is placed over the icons when inactive.

-	
	 200
	HE THE

	Sensor working in order	Sensor inactiv
Multimedia		
Compass	•	(
GPS		
Fish Finder	<b>©</b>	
Radar	-	-
Weather*	<b>-</b>	<b>&amp;</b>

\* USA only

#### **Text Message**

The text messages include operational guide and alarm messages. When set alarm criteria are met or violated, the status bar turns red and the warning status message is shown in the status bar.





# IP Camera & External Video Camera Displays

NavNet 3D displays video input from onboard IP cameras and analog video cameras, allowing you to monitor the engine room and surroundings while navigating from the helm or keeping an eye on blind spots while docking. The MFD8 and MFD12 incorporates two video input ports, while the MFDBB has four video input ports, supporting multiple video sources to be displayed at the same time for enhanced navigation monitoring. Up to four IP cameras can be connected to the network. Pan, tilt and zoom features can be controlled from the NavNet 3D scrolling pad when utilizing Axis IP cameras with these capabilities.









#### **Onboard Monitoring**





#### **Engine Room Monitoring**






Radar

video camera

Fish finder





## **Enhanced Radar-Chart Overlay, ARPA Target Tracking and Echo Trail**

vessel traffic around your craft. This would boost your situational

awareness, which ultimately leads to safer boating.

When interfaced with the highly accurate heading data from the SC-30/50/110 Satellite Compass, NavNet 3D radar-chart overlay, ARPA target tracking and echo trail functions can be greatly enhanced.

Even when your craft turns around quickly or run into rough sea conditions, NavNet 3D with the SC-30/50/110 presents clear and stable radar echo trails, constant ARPA target tracking and spot-on radar-chart overlay.



Radar-Chart overlay

Radar echo trail

#### **AIS Target Tracking**

When FURUNO AIS FA-30/50/150 is interfaced with NavNet 3D, the AIS information is integrated into the NavNet 3D network to facilitate enhanced monitoring of the surrounding area from any station. Up to 100 AIS targets can be tracked and displayed with five different symbols to indicate their status. Detailed information about a specific target can be viewed in a pop-up AIS data window when you select the target with the cursor.

#### What is AIS?

The Automatic Identification System (AIS) improves the safety level of boating by exchanging information about the status of your ship with other AIS-equipped craft nearby. The system utilizes VHF broadcasts to handle information about the surrounding area, such as other craft and buoys and other aids-to-navigation.

The AIS data includes target position, course and speed over ground, allowing you to foresee the course changes of particular targets. AIS targets are constantly visible even when they are shrouded in fog or darkness, or hidden behind headlands, river bends or other obstructions.

#### Information to be Exchanged

# Dynamic Data Ship's Position

- Coordinated Universal Time (UTC)
- Course over Ground (COG)
- Speed over Ground (SOG) Rate of Turn (ROT)
- Heading
- Navigation Status Static Data
- MMSI (Maritime Mobile Service Identity)
- ► IMO Number

- Ship's NameType of Ship
- Call Sign Length and Beam
- Location of Position-Fixing Antenna on the Ship

#### Voyage-Related Data

- ➤ Ship's Draft
- Hazardous Cargo
- ▶ Destination and Estimated Time of Arrival (ETA)

Safety-Related Messages



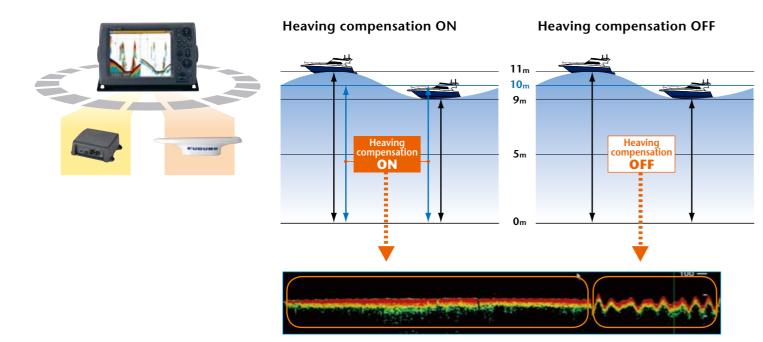






#### Heaving Compensation with Satellite Compass SC-30/50/110

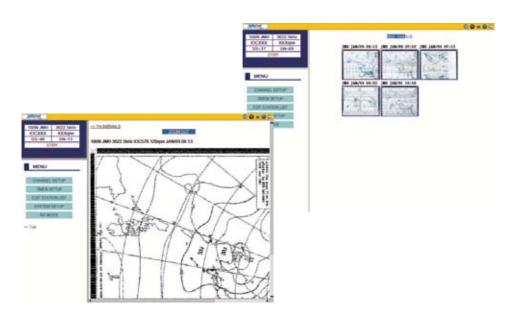
Unstable fish finder presentation caused by craft's heaving motion will no longer be an issue. FURUNO's Satellite Compass SC-30/50/110 detects your craft's heaving motion and transfers the data to the networked fish finder. The network fish finder, in its turn, will correct the echo distortion to deliver a stable underwater presentation to your network.



#### **FAX-30**

Turn your NavNet 3D display into Weather fax and NAVTEX receiver by connecting the FAX-30 into the NavNet 3D network.

- ▶ Up to 12 satellite photos can be stored in memory
- ▶ Programmed with all currently available facsimile stations: up to 320 channels storable
- ▶ Presentation in monotone, 16-gradation gray scale or color (three patterns of color presentation are available)
- ▶ Built-in NAVTEX receiver (490 kHz and 518 kHz) can store up to 130 messages





# WWW. NAVNET. COM

Whenever you require any information about NavNet 3D, just visit our web site, solely dedicated to the current and would-be users of NavNet 3D, www.NavNet.com. At NavNet.com, you can access the contents with in-depth product information from various angles, including a NavNet 3D demonstration film, introduction to the product, product specifications, online tutorial, system suggestions and online system builder and much more! Also, you can find answers to questions you may have in our solution database (FAQs) on the web site.





#### Chart update and software update available for your NavNet 3D



Make sure that your NavNet 3D system has the latest versions of chart data and Operating System software in order to maximize your boating experience with NavNet 3D. As a valued NavNet 3D user, you can check your system to see if you have the latest version of chart data and Operation System software on your NavNet 3D from "My NavNet" within www.navnet.com. If you find that the newer versions of the Operating System software are available, you can update your system software from "My NavNet" absolutely free of charge! Also, if the newer version of the chart data of your region is available, you can purchase the unlock code for the updated chart data from this page! Go register now and create your own account with "My NavNet" at https://secure.navnet.com/mynavnet/.

"My NavNet" gives you a number of other premium benefits. These include receiving breaking news on NavNet 3D, obtaining a variety of support, and much more. In order to register with "My NavNet", you will need to have registration number imprinted on the Registration Sheet you can find in the product package of your MFDs. Also, you can register your NavNet 3D family products (serial number of a product is required for registration).

You can register the following products with "My NavNet" in order for you to benefit from the total package of unbeatable support:

MFDBB, MFD12, MFD8, DRS2D, DRS4D, DRS4A, DRS6A, DRS12A, DRS25A, DCU12, DFF1, DFF3, BBDS1, SC-30, FI-50, FA-30, FA-50, GP-330B, GP-33, RD-33, NAVpilot 700 Series, PG-700, WS-200, DST-800.

When placing a purchase order for the unlock code, you will need to enter your NavNet 3D System ID, which can be obtained from the menu "My NavNet" in your MFD.







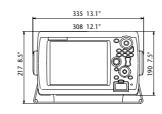




Multi Function Display		MFD8	MFD12	
DISPLAY UNIT				
Туре		8.4" Color TFT LCD	12.1" Color TFT LCD	
Screen Size		8.4", 170.4 x 127.8 mm	12.1", 246.0 x 184.5 mm	
Screen Resolution		VGA 640 x 480 pixels	SVGA 800 x 600 pixels	
Screen Brightness		700 cd (typical)	1100 cd (typical)	
Display Colors		Chart Plotter/Menu: 65,536 colors Fi		
Language			uese, Swedish, Danish, Norwegian, Finnish, Dutch, Japanese	
PLOTTER CHARACT	ERISTICS	<u> </u>	, , , , , , , , , , , , , , , , , , ,	
Memory Capacity		Up to 10,000 points for ship's tracks, 2000 user points, 200 planned routes (100 points per route)		
Display Modes		Course plot, NAV data. Navigational instr	rument display, Engine monitoring display	
Latitude Limit		Between 85	°N and 85°S	
Alarms		Anchor Watch, XTE, Proximity, Depth, Temperature	e, Speed, Trip Log, Countdown, Timer, Alarm Clock	
RADAR CHARCTERI	STICS		, , , , , , , , , , , , , , , , , , ,	
Display Modes		Head-up, Course-up*, North-up*, Relative Motion, True Motion*	* (*Heading input required **Heading and speed inputs required)	
Echo Trail		Interval: 15 s 30 s 1 min 3 mins 6 n	nins, 15 mins, 30 mins and continuous	
INTERFACE		micrvai. 13 3, 30 3, 1 mill, 3 mills, 0 m	mis, 13 mis, 33 mis una continuous	
LAN		1 Port 10	0 BASE-TX	
NMEA0183			nput/Output	
	Input:	DBK, DBS, DBT, DTM, GGA, GLL, GNS, HDG, HDM, HDT, MDA, MTW, MWV, RMA, RMC, ROT, VDM, VHW, VTG, VWR, VWT, ZI FURUNO Proprietary Sentences are used for pitch, roll and heave data input from FURUNO Satellite Compass SC series.		
Interface (NMEA0183)	Output:	AAM, APB, BOD, BWC, BWR, DBT, DPT, DTM, GGA, GLL, GNS, GTD, HDG, HDT, MTW, MWV, RMA, RMB, RMC, ROT, VHW, VTG, WPL XTE, ZDA, ZTG, FURUNO Proprietary Sentence is used for true heading, pitch and roll data output.		
CAN bus/NMEA2000®	<u> </u>	1 Port		
CAIN DUS/INIVIEAZUUU	ı	059392, 059904, 060928, 126208, 126992, 126996, 127245, 127250, 127251, 127257, 127258, 127488, 127489, 128259,		
Interface	Input:	128267, 129025, 129026, 129029, 129033, 129044, 129538, 129540, 129808, 130306, 130310, 130311, 130577		
(CAN bus/NMEA2000®*)	Output:	059392, 059904, 060928, 126208, 126464, 126992, 126996, 127245, 127250, 127251, 127257, 127258, 128275, 128259, 128267, 129025, 129026, 129029, 129033, 129284, 130306, 130310, 130311		
USB Port		1 Port (I	USB 1.1)	
Video Output		1 Port (DVI-D VGA) 1 Port (DVI-D SVGA)		
Video Input		2 Ports (NTSC/PAL)		
Line Out			Port	
SD Card Slot		2 Slots		
Variable Line Level Stere	eo Output	N/A		
ENVIRONMENT				
	Display Unit	15°C to 155°C		
Temperature (IEC60945)	Processor Unit	-15°C to +55°C		
	Control Unit	N/A		
	Display Unit	IP56 (IEC60529)		
Waterproofing	Processor Unit	N/A		
Control Unit		N/A		
POWER SUPPLY				
			4 VDC	
		29 W/73 W (with DRS2D)/77 W (DRS4D)/104 W (with DRS4A)/ 131 W (with DRS6A)/143 W (with DRS12A)/174 W (with DRS25A)	41 W/86 W (with DRS2D)/91 W (DRS4D)/132 W (with DRS4A)/ 144 W (with DRS6A)/159 W (with DRS12A)/186 W (with DRS25A)	
		100/110/220/230 VAC with optional	rectifier RU-1746B-2/PR-62/RU-3423	

<sup>\*</sup> With regard to the NMEA 2000 PGN specifications, please refer to P.37.

# Multi Function Display (Table-top Mount) MFD8 4.7 kg 10.4 lb

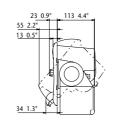


MFD8 MFD12

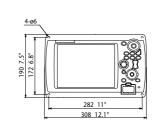
GP-320B

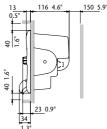
DRS4A

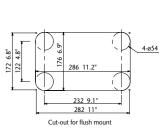
DRS12A



# Multi Function Display (Flush Mount) MFD8 3.9 kg 8.6 lb

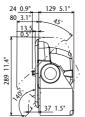




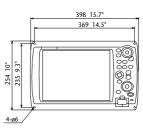


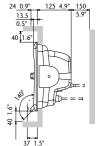
# Multi Function Display (Table-top Mount) MFD12 6.8 kg 15.0 lb

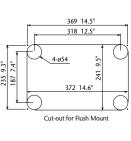




# Multi Function Display (Flush Mount) MFD12 5.4 kg 11.9 lb









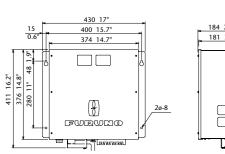


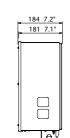


Multi Function Display		MFDBB	
DISPLAY UNIT	_		
Туре		Custom monitor of your choice	
Screen Size		Please refer to the specifications of DCU12, MU-120C/155C/170C	
Screen Resolution		SVGA 800 x 600 pixels, XGA 1024 x 768 pixels or SXGA 1280 x 1024 pixels	
Screen Brightness		Please refer to the specifications of DCU12, MU-120C/155C/170C	
Display Colors		Chart Plotter/Menu: 262,144 colors Fish Finder: 64 colors Radar: 256 colors	
Language		English (US & UK), French, Spanish, German, Italian, Portuguese, Swedish, Danish, Norwegian, Finnish, Dutch, Japanese	
PLOTTER CHARACT	TERISTICS		
Memory Capacity		Up to 10,000 points for ship's tracks, 2000 user points, 200 planned routes (100 points per route)	
Display Modes		Course plot, NAV data, Navigational instrument display, Engine monitoring display	
Latitude Limit		Between 85°N and 85°S	
Alarms		Anchor Watch, XTE, Proximity, Depth, Temperature, Speed, Trip Log, Countdown, Timer, Alarm Clock	
RADAR CHARCTERI	ISTICS	, , , , , , , , , , , , , , , , , , ,	
Display Modes		Head-up, Course-up*, North-up*, Relative Motion, True Motion**	
-17 ···		(*Heading input required **Heading and speed inputs required)	
Echo Trail		Interval: 15 s, 30 s, 1 min, 3 mins, 6 mins, 15 mins, 30 mins and continuous	
INTERFACE		meral 10 y 50 y 1 may 5 may 5 may 50	
LAN		4-Port Hub is included. 100 BASE-TX	
NMEA0183		3 Ports for Input/Output	
1111210103		DBK, DBS, DBT, DPT, DTM, GGA, GLL, GNS, HDG, HDM, HDT, MDA, MTW, MWV, RMA, RMC, ROT, VDM, VHW, VTG, VWR, VWT, ZDA	
Interface (NMEA0183)	Input:	FURUNO Proprietary Sentences are used for pitch, roll and heave data input from FURUNO Satellite Compass SC series.	
	Output:	AAM, APB, BOD, BWC, BWR, DBT, DPT, DTM, GGA, GLL, GNS, GTD, HDG, HDT, MTW, MWV, RMA, RMB, RMC, ROT, VHW, VTG, WPL, XTE, ZDA, ZTG, FURUNO Proprietary Sentence is used for true heading, pitch and roll data output.	
CAN bus/NMEA2000®	·	1 Port	
Interface	Input:	059392, 059904, 060928, 126208, 126992, 126996, 127245, 127250, 127251, 127257, 127258, 127488, 127489, 128259, 128267, 129025, 129026, 129029, 129033, 129044, 129538, 129540, 129808, 130306, 130310, 130311, 130577	
(CAN bus/NMEA2000®*)	Output:	059392, 059904, 060928, 126208, 126464, 126992, 126996, 127245, 127250, 127251, 127257, 127258, 128275, 128259, 128267, 129025, 129026, 129029, 129033, 129283, 129284, 130306, 130310, 130311	
USB Port		2 Ports (USB 2.0)	
Video Output		2 Ports (DVI-I)	
Video Input		4 Ports (NTSC/PAL)	
Line Out		1 Port	
SD Card Slot	-	2 Slots	
Variable Line Level Ster	eo Output	1 Port	
ENVIRONMENT			
	Display Unit	-15°C to +55°C (DCU12)	
Temperature (IEC60945)	Processor Unit	0°C to +45°C	
remperature (IEC00743)	Control Unit	-15°C to +55°C	
Waterproofing	Display Unit	IP56 (DCU12 when flush mounted) IEC60529	
	Processor Unit	IP20	
	Control Unit	IP56 (MCU-001 when flush mounted) IEC60529	
POWER SUPPLY			
		12-24 VDC	
		104 W/149 W (with DRS2D)/154 W (DRS4D)/195 W (with DRS4A)/	
		207 W (with DRS6A)/222 W (with DRS12A)/249 W (with DRS25A)	
		100/110/220/230 VAC with optional rectifier RU-1746B-2	
: Mith namend to the NIME	1 2000 BCN		

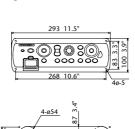
<sup>\*</sup> With regard to the NMEA 2000 PGN specifications, please refer to P.37.

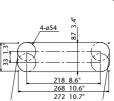
# Multi Function Display MFDBB BlackBox Processor Unit MPU-001 15.0 kg 33.1 lb

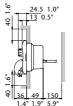


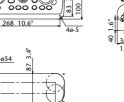


#### BlackBox Control Unit MCU-001 1.0 kg 2.2 lb

















Network Fish Finder	DFF1/BBDS1	DFF3		
TRANSCEIVER & DISPLAY	DFF1/BBD31	DFF3		
Display Modes	Single (50 or 200 kHz), Dual (50 and 200 kHz), Bottom-lock, Bottom-Zoom, Bottom Discrimination, Marker Zoom, A-Scope	Single (High or Low frequency), Dual (Both High and Low frequencies), Bottom-lock, Bottom-Zoom, Bottom Discrimination, Marker Zoom, A-Scope		
Frequency	Dual frequency 50 kHz and 200 kHz	The synthesized transducer works with dual frequencies between 28 and 200 kHz		
Outpot Power	600 W/1 kW	1, 2 or 3 kW		
Range Scale	Any range customized	between 2 and 1,200 m		
Range Phasing	Up to 2,400 m (8,000 ft, 1,300 fa)	Up to 2,400 m (8,000 ft, 1,300 fa)		
ENVIRONMENT				
Temperature	-15°C to	o +55°C		
Water Proofing	IEC 605	29 IP20		
POWER SUPPLY				
	12-24 VDC			
	12 W 30 W			
TRANSDUCERS (Specify when ordering)				
	600 W 50/200 kHz: 520-5PSD (Plastic, thru-hull), 520-5MSD (Bronze, thru-hull), 520-5PWD (Plastic, transom), 525ST-MSD (Bronze, thru-hull) with speed/temp sensor), 525ST-PWD (Plastic, transom, with speed/temp sensor) 1kW (Optional Matching box, MB-1100 may be required) 50 kHz*: 50B-6, 50B-6B, 50B-9B 200 kHz*: 200B-5S, 50/200 kHz: 50/200-1T, 50/200-12M	28 kHz     28F-8, 28F-18, 28BL-6HR, 28F-24H, 28BL-12HR       38 kHz     38BL-9HR, 38BL-15HR       50 kHz     50B-6/6B, 50B-9B, 50B-12, 50BL-12HR, 50F-24H, 50BL-24HR       68 kHz     68F-8H, 68F-30H       82 kHz     82B-35R       88 kHz     88B-8, 88B-10, 88F-126H       107 kHz     100B-10R       150 kHz     150B-12H       200 kHz     200B-5S, 200B-8/8B, 200B-12H       50/200 kHz     50/200-15T, 50/200-17, 50/200-12M		

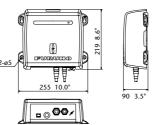




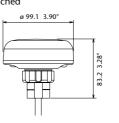


	GPS/WAAS Red	ceiver Antenna		
	GP-320B	GP-330B		
RECEIVER CHARA	CTERISTICS			
Receiver Type	Twelve discre	ete channels,		
	C/A code, all-i	n-view, WAAS		
Receiving Frequency	L1 (1575	.42 MHz)		
Time to First Fix	12 s (warm start)	90 s (cold start)		
Tracking Velocity	999	9 kt		
Geodetic Systems	WGS-84, NAD	-27 and others		
Accuracy	10 m (GPS)	3 m (WAAS)		
<b>ENVIRONMENT</b> (I	EC 60945 test method)			
Temperature	-25°C to +70°C	-25°C to +55°C		
Waterproofing	IEC 60529 IPX6	IEC 60529 IP56		
POWER SUPPLY				
	12-24 VDC	12 VDC		
	1.3 W	1.8 W		

# Network Fish Finder DFF1 1.3 kg 2.9 lb

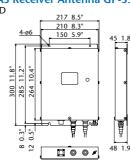


#### GPS/WAAS Receiver Antenna GP-320B 0.8 kg 1.8 lb 10 m cable attached



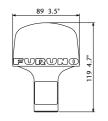
Network Fish Finder DFF3
3.8 kg 8.4 lb 6 0.24 

# GPS/WAAS Receiver Antenna GP-330B Weight: TBD

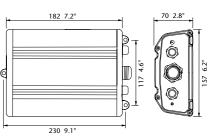




#### Network Weather Facsimile Receiver FAX-30 TRANSCEIVER CHARACTERISTICS 80 kHz to 160 kHz, 2 MHz to 25 MHz, Frequency Range 490 kHz, 518 kHz (NAVTEX) Class of Emmision F3C, J3C, F1B (NAVTEX) Receiving System Double superheterodyne Receiving System Storage Fax: 12 pictures NAVTEX: 130 messages ENVIRONMENT Temperature (IEC 60945 test method -15°C to +55°C IEC 60529 IPX2 Waterproofing POWER SUPPLY 12-24 VDC 12 W



Network Weather Facsimile Receiver FAX-30 2.0 kg 4.4 lb





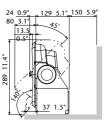


<b>Display Control</b>	Unit	DCU12	
DISPLAY UNIT			
Screen Size		12.1 inches, 246.0 x 184.5 mm	
Resolution		SVGA 800 x 600 pixels	
Contrast Ratio		600: 1	
Viouring Angle	Vertical	+45 to -55°	
Viewing Angle	Horizontal	left 70° to right 70°	
Brightness		1100 cd	
INTERFACE			
DVI input		1 port, DVI-D	
Composite (RCA) in	put	NA	
ENVIRONMENT	(IEC 60945 test m	nethod)	
Temperature		-15°C to +55°C	
Waterproofing		IP56 (when flush-mounted)	
POWER SUPPLY			
		12-24 VDC	

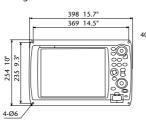
N.B. DCU12 is a display option for MFDBB.

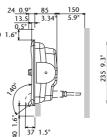
Display Control Unit (Table-top Mount) DCU12 5.7 kg 12.6 lb

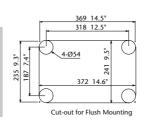




Display Control Unit (Flush Mount) DCU12 5.4 kg 11.9 lb



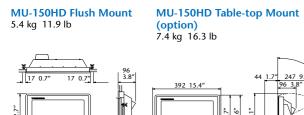






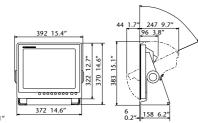


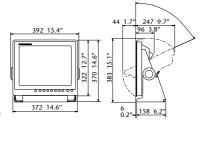
LCD Display		MU-150HD	MU-190HD	
DISPLAY UNIT				
Screen Size		15 inches, 304.1 x 228.1 mm	17 inches, 338.0 x 270.0 mm	
Resolution		XGA 1024 x 768 pixels	SXGA 1280 x 1024 pixels	
Contrast Ratio		600: 1	900: 1	
Viouina Analo	Vertical	up 80° to down 80° or more		
Viewing Angle	Horizontal	left 80° to right 80° or more		
Brightness		Max. 1000 cd/m², Min. 0.2 cd/m² or under		
INTERFACE				
Analog RGB		1 port, D-SUB/15 pins		
DVI		2 ports, DVI-D		
Composite (RCA) in	put	3 ports, NTSC/PAL		
ENVIRONMENT	(IEC 60945 test method)			
Temperature		-15°C to +55°C		
Waterproofing		IP56 (CFR46 Front Panel), IP22 (Back Panel)		
<b>POWER SUPPLY</b>				
		12-24 VDC, 4.5 - 2.2 A	12-24 VDC, 8.4 - 3.9 A	



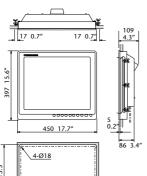
372 14.6"

4-Ø18



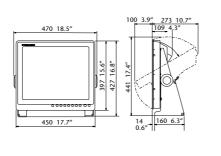


# MU-190HD Table-top Mount (option) 11 kg 24.3 lb



442 17.4"

# MU-190HD Flush Mount 8.2 kg 18.1 lb





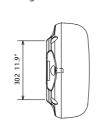


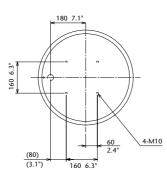


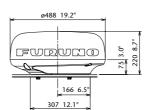


NavNet 3D Radar Sensor		DRS2D	DRS4D	DRS4A	
ANTENNA					
Peak Output Power		2.2 kW	4 kW	4 kW	
Туре		19" Radome	24" Radome	3.5' Open	
RF TRANSCEIVE	R				
Frequency			9410 ± 30 MHz		
Pulselength & PRR		0.08 µs/3000 Hz (0.0625 to 0.75 nm) 0.15 µs/3000 Hz (1 to 1.5 nm) 0.3 µs/1500 Hz (2 nm) 0.5 µs/1000 Hz (3 to 4 nm) 0.7 µs/600 Hz (6 to 8 nm) 0.8 µs/600 Hz (12 to 24 nm)	0.08 μs/3000 Hz (0.0625 to 0.75 nm) 0.15 μs/3000 Hz (1 to 1.5 nm) 0.3 μs/1500 Hz (2 nm) 0.5 μs/1000 Hz (3 to 4 nm) 0.7 μs/600 Hz (6 to 8 nm) 0.8 μs/600 Hz (12 to 36 nm)	0.08 μs/3000 Hz (0.0625 to 0.75 nm) 0.15 μs/3000 Hz (1 to 1.5 nm) 0.3 μs/1500 Hz (2 nm) 0.5 μs/1000 Hz (3 to 4 nm) 0.7 μs/600 Hz (6 to 8 nm) 0.8 μs/600 Hz (12 to 48 nm)	
Dague Width	Horizontal	5.2°	4.0°	2.3°	
Beam Width	Vertical	25°	25°	22°	
Range Scales		0.0625 to 24 nm	0.0625 to 36 nm	0.0625 to 48 nm	
Antenna Rotation S	peed		24/36/48 rpm		
Wind Load		Relative Wind 70 kt			
ENVIRONMENT					
Temperature		-30°C to + 55°C			
Waterproofing		IP26			
	MFD8		vided by the Display Unit)	PSU-012 (75 W)	
Power Amp Unit	MFD12		ot required (Power Provided by the Display Ur		
	MFDBB	No	ot Required (Power Provided by the BB Process	sor)	

# 19" Radome Radar Sensor DRS2D 6.5 kg 14.3 lb

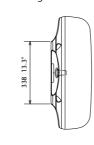


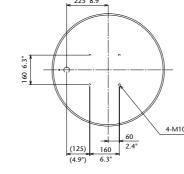


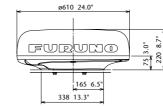


#### 24" Radome Radar Sensor DRS4D

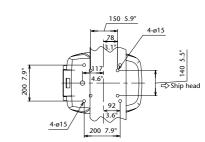
7.5 kg 16.5 lb

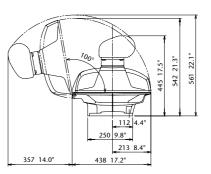


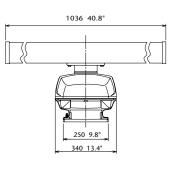




# 3.5' Open Radar Sensor DRS4A 25 kg 55.1 lb













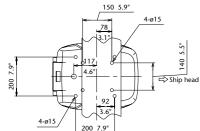


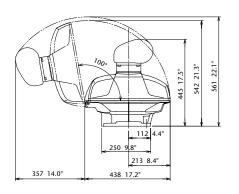
NavNet 3D Radar Sensor		DRS6A	DRS12A	DRS25A	
ANTENNA					
Peak Output Power		6 kW	12 kW	25 kW	
Туре		4' Open	4'/6' Open	4'/6' Open	
RF TRANSCEIVE	R				
Frequency			9410 ± 30 MHz		
Pulselength & PRR		0.08 µs/3000 Hz (0.0625 to 0.75 nm) 0.15 µs/3000 Hz (1 to 1.5 nm) 0.3 µs/1500 Hz (2 nm) 0.5 µs/1000 Hz (3 to 4 nm) 0.7 µs/600 Hz (6 to 8 nm) 0.8 µs/600 Hz (12 to 64 nm)	0.08 µs/3000 Hz (0.0625 to 0.75 nm) 0.15 µs/3000 Hz (1 to 1.5 nm) 0.3 µs/1500 Hz (2 nm) 0.5 µs/1000 Hz (3 to 4 nm) 0.7 µs/600 Hz (6 to 8 nm) 0.8 µs/600 Hz (12 to 64 nm) 0.8 µs/550 Hz (72 nm) 1.9°/1.4°	0.08 μs/3000 Hz (0.0625 to 0.75 nm) 0.15 μs/3000 Hz (1 to 1.5 nm) 0.3 μs/1500 Hz (2 nm) 0.5 μs/1000 Hz (3 to 4 nm) 0.7 μs/600 Hz (6 to 8 nm) 0.8 μs/600 Hz (12 to 64 nm) 0.8 μs/550 Hz (72 to 96 nm) 1.9°/1.4°	
Beam Width	Horizontal Vertical	7.9 22°	22°/22°	22°/22°	
Range Scales		0.0625 to 64 nm	0.0625 to 72 nm	0.0625 to 96 nm	
Antenna Rotation S	peed		24/36/48 rpm		
Wind Load		Relative Wind 70 kt			
ENVIRONMENT					
Temperature		-30°C to + 55°C			
Waterproofing			IP26		
	MFD8	PSU-012 (102 W)	PSU-012 (118 W)	PSU-013 (145 W)	
Power Amp Unit	MFD12	Not required (Power Provided by the Display Unit)	PSU-012 (118 W)	PSU-013 (145 W)	
	MFDBB	Not Required (Power Prov	ided by the BB Processor)	PSU-013 (145 W)	

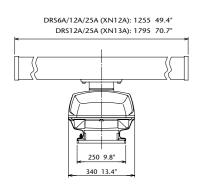
# 4' Open Radar Sensor DRS6A/12A/25A 25 kg 55.1 lb

# 6' Open Radar Sensor DRS12A 26 kg 57.3 lb

# 6' Open Radar Sensor DRS25A 28 kg 61.7 lb







nput		Output	
PGN	Details	PGN	Details
059392	ISO Acknowledgement	059392	ISO Acknowledgement
059904	ISO Request	059904	ISO Request
060928	ISO Address Claim	060928	ISO Address Claim
	NMEA - Request group function		NMEA - Request group function
126208	NMEA - Command group function	126208	NMEA - Command group function
	NMEA - Acknowledge group function		NMEA - Acknowledge group functio
126992	System Time	126464	PGN List
126996	Product Information	126992	System Time
127245	Rudder	126996	Product Information
127250	Vessel Heading	127245	Rudder
127251	Rate of Turn	127250	Vessel Heading
127257	Attitude	127251	Rate of Turn
127258	Magnetic Variation	127257	Attitude
127488	Engine parameters, Rapid Update	127258	Magnetic Variation
127489	Engine Parameters, Dynamic	128275	Distance Log
128259	Speed	128259	Speed
128267	Water Depth	128267	Water Depth
129025	Position, Rapid Update	129025	Position, Rapid Update
129026	COG & SOG, Rapid Update	129026	COG & SOG, Rapid Update
129029	GNSS Position Data	129029	GNSS Position Data
129033	Time & Date	129033	Time & Date
129044	Datum	129283	Cross Track Error
129538	GNSS Control Status	129284	Navigation Data
129540	GNSS Satellites in View	130306	Wind Data
129808	DSC Call Information	130310	Environmental Parameters
130306	Wind Data	130311	Environmental Parameters
130310	Environmental Parameters		
130311	Environmental Parameters		
130577	Direction Data		

NOTE