FURUNO®

Ultrasonic Weather Station and Nav Repeater

WEATHER STATION FUNCTIONS WITH RD30

Apparent and True Wind Speed and Direction

Wind Chill Temperature

Barometric Pressure

Air Temperature

GPS Lat/Lon

Compass, Heading



Furuno's RD30 & PB150 - The Ultimate Weather Station

Updated vessel weather information is an essential part of the boating experience. Furuno has joined forces with Airmar to bring you the Ultimate Weather Station! By combining Furuno's popular RD30 Nav Data Repeater with the PB150 Weather Station, you can now display important weather information in a large, easy-to-read format. As an added bonus, the PB150 has been fitted with a state-of-the-art Furuno GPS sensor, allowing you to utilize the PB150 as a back-up GPS sensor. With our Ultimate Weather Station, you have your own personal weatherman on-board the boat 24 hours a day, 7 days a week! (Note: RD30 and PB150 are sold separately.)

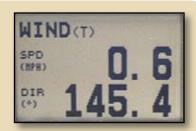
PB150 FEATURES AT A GLANCE:


- Measures wind speed and direction without any moving parts
- Continuous operation in adverse weather conditions
- Standard 1" mount accommodates existing mounting hardware
- Quick disconnect for easy removal
- ➤ NMEAo183 compatible
- ➤ Internal Furuno GPS sensor standard
- ➤ Internal compass standard for true wind speed and direction computation
- ➤ Optional combiner interface allows PB150 to be displayed simultaneously on both the RD30 and a PC

RD30 FEATURES AT A GLANCE:

- Organizes data from PB150 or any NMEA0183 device you prefer
- ➤ 4.5″ Silver Bright LCD
- ➤ Low power consumption less than 2 Watts
- ➤ Audible alarms for temperature, course error, ship speed, cross track error, depth and arrival
- ➤ Positive display of own ship position, apparent and true wind, air temperature, barometric pressure, dew point temperature, relative humidity*, wind chill, water temperature, depth and more
- Match with Furuno Smart Sensor for depth readings as shallow as 2 feet

*with appropriate sensor





Customize the RD30 screen to show the weather information that is important to you either numerically or graphically.

TECHNICAL SPECIFICATIONS

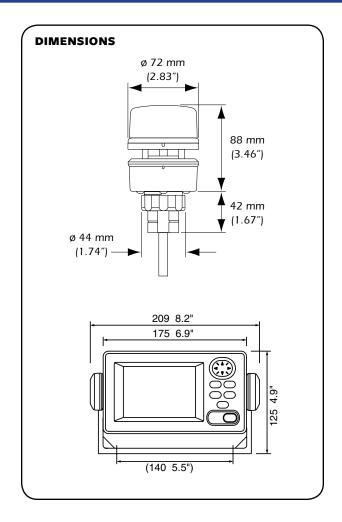


Furuno RD30 direct



Furuno NavNet 1/vx2 through RD30





SPECIFICATIONS

Wind Speed Range	o to 80 knots
Wind Speed Resolution	o.1 knot
Wind Direction Resolution	1°
Wind Direction Sensitivity	+/- 1.5°
Temperature Range	-25°C to 55°C
Temperature Accuracy	+/- 1°C
Compass Sensing	+/- 1° typically

Note: PB150 reading accuracy may be degraded at temp below 0 $^{\circ}$ C

Barometric Pressure Range	850-1150 mb
	(25"-34"Hg)
Barometric Pressure Accuracy	+/- 20 mbar
Barometric Pressure Resolution	+/- 1.1 mbar
Supply Voltage	10-16 VDC
Supply Current	<150 mA
Weight	285 grams

DATA OUTPUT PROTOCOL - NMEA0183 SENTENCE STRUCTURE

\$WIMWVWind Speed & Angle	\$WIMWDWind Direction & Speed	\$WIMWT True Wind Direction & Speed
\$WIMDAMeteorological Composite	\$WIXDRWind Chill Temperature	\$ WIMWMRRelativeWindDirection&Speed
\$GPGGAGPS Fix Data	\$GPGLLGeographic Position L/L	\$GPZDA Time & Date
\$GPRMCRecommended Min. GNSS	\$GPVTGCOG and SOG	\$HCHDG Heading, Deviation, Variation
\$GPDTM Datum Reference	\$GPGSVSatellites In View	\$GPGSA GNSS DOP + Active Satellite
		ALL SPECIFICATIONS SUBJECT TO CHANGE WITHOUT NOTICE